2022 American Community Survey 1-Year Estimates

Pre-Release Webinar

September 7, 2023

Webinar Slides

census.gov/newsroom/press-kits/2023/acs-1year-estimates.html



The American Community Survey Before We Start

- ✓ Press kit and slides are available at census.gov/newsroom/press-kits/2023/acs-1year-estimates.html
- ✓ Webinar recording will be posted a few days after the webinar
- ✓ If you are in need of closed captioning, click on the "cc" button in the lower left corner of WebEx
- ✓ Use the Q&A feature in the lower right corner of WebEx to submit a question to our subject matter experts during the webinar



The American Community Survey Speakers

Host Jewel Jordan

Public Affairs Specialist

Public Information Office

Presenters | Gretchen Gooding

Branch Chief

American Community Survey Office

Maria Valdisera

Program Analyst

Center for Enterprise Dissemination



The American Community Survey Outline

- Upcoming ACS Data Releases
- ACS Basics
- Updates for 2022 ACS 1-Year Release
- Resources for Learning More
- Q&A
- Data.census.gov Updates and Accessing Data
- Final Q&A



The American Community Survey 2022 ACS 1-Year Release Schedule



MEDIA EMBARGO: Tuesday, September 12, 2023

- Embargo at 10:00 a.m. (ET), Includes 2022 ACS 1-year estimates:
 - 1-year data products
 - Press Kit: <u>census.gov/newsroom/press-kits/2023/acs-1-year-estimates.html</u>

PUBLIC RELEASE: Thursday, September 14, 2023

- Release at 12:01 a.m. (ET), Includes 2022 ACS 1-year estimates:
 - All 1-year data products
 - ACS Data Tools: data.census.gov, My Congressional District, QuickFacts, API



The American Community Survey Upcoming ACS Releases

5-Year Public Use Microdata Sample (PUMS)

5-Year Variance Replicate Estimates

2022 ACS 1-Year Release

Data Products	Release
1-Year Estimates Media Embargo	September 12, 2023
1-Year Estimates Public Release	September 14, 2023
1-Year Public Use Microdata Sample (PUMS)	October 19, 2023
1-Year Supplemental Estimates	October 19, 2023
2018-2022 ACS 5-Year Release	
Data Products	Release
5-Year Estimates Media Embargo	December 5, 2023
5-Year Estimates Public Release	December 7, 2023



January 25, 2024

January 25, 2024

The American Community Survey ACS vs. CPS



- 2022 income, poverty, and health insurance estimates from the Current Population Survey Annual Social and Economic Supplement (CPS ASEC) will be released September 12
- Estimates from CPS ASEC and ACS differ for a number of reasons, but trends over time tend to be similar across the surveys
- Recommendations:
 - National estimates -> CPS ASEC
 - Subnational estimates -> ACS




The American Community Survey Outline

- Upcoming Releases
- ACS Basics
- Updates for 2022 ACS 1-Year Release
- Resources for Learning More
- Q&A
- Data.census.gov Updates and Accessing Data
- Final Q&A



The Foundation

- The nation's most current, reliable, and accessible data source for local statistics on critical planning topics such as age, children, veterans, commuting, education, income, and employment
- Surveys **3.5 million** addresses and helps inform how trillions of dollars in federal funds are distributed each year
- Covers 40+ topics, supports over 300 evidence-based federal government uses
- Three key annual data releases:
 - 1-year Estimates (for large populations, geographies of 65,000+ population)
 - 1-year Supplemental Estimates (for small populations, geographies of 20,000+ population)
 - 5-year Estimates (for very small populations, geographies down to Census Tracts and Block Groups)
- Officially started in 2005 (1-year estimates=2005; 5-year=2005-2009)





Content Overview

POPUL	ATION	HOUSING
SOCIAL Ancestry Citizenship Citizen Voting Age Population Disability Educational Attainment Fertility	DEMOGRAPHIC Age Hispanic Origin Race Relationship Sex ECONOMIC	Computer & Internet Use Costs (Mortgage, Rent, Taxes, Insurance) Heating Fuel Home Value Occupancy Plumbing/Kitchen Facilities Structure
Grandparents Language Marital Status Migration School Enrollment Veterans	Class of Worker Commuting Employment Status Food Stamps (SNAP) Health Insurance Income Industry & Occupation Weeks Worked	Tenure (Own/Rent) Utilities Vehicles Year Built Year Moved In



The American Community Survey 1-Year Geography



- More than 13,800 geographic areas
- Geographic areas of 65K+ total population including
 - Nation
 - All States, DC, and Puerto Rico
 - All Metropolitan Statistical Areas
 - All Congressional Districts (118th Congress)
 - Other geographic areas with a population of 65,000 or more





The American Community Survey Introduction to the American Community Survey

Introduction to the American Community Survey (ACS)

August 23, 2023

Mary Ana McKay American Community Survey Office

Slides are available at https://www.census.gov/programs-surveys/acs/news/events.html

This webinar is being recorded. The recording will be available after the webinar.







The American Community Survey Outline

- Upcoming Releases
- ACS Basics
- Updates for 2022 ACS 1-Year Release
- Resources for Learning More
- Q&A
- Data.census.gov Updates and Accessing Data
- Final Q&A



The American Community Survey ACS Geography Changes



- Boundary changes typically occur due to annexation, disincorporation, and geocoding updates
- 2020-based Public Use Microdata Sample Areas (PUMAs) and Urban Areas
- 118th Congressional Districts
- Connecticut counties replaced with nine planning zones



The American Community Survey Geography Boundaries by Year



Legal Areas

Legally defined geographic areas used in the ACS are updated on an annual basis from a variety of programs, including: the Boundary and Annexation Survey (BAS), the Redistricting Data Program and the School District Review Program.

Summar y Level	Geographic Area	Vintage of Geographic Area for 2022 ACS Estimate Year
040	State and State Equivalent	January 1, 2022
050	County or equivalent (Alaska boroughs, Louisiana parishes, Puerto Rico municipios, independent cities)	January 1, 2022
County Su	bdivision	
067	Township, Minor Civil Division (MCD)/Barrio and Barrio-Pueblo	January 1, 2022
Place		
160	Incorporated Place	January 1, 2022

Statistical Areas

For **statistical areas**, boundary changes are mostly associated with updates from each decennial census. Statistical areas are designed to have stable boundaries over time.

Summar y Level	Geographic Area	Vintage of Geographic Area for 2022 ACS Estimate Year
050	County Equivalent (Census Areas in Alaska)	January 1, 2022
County Su	bdivision	
060	Census County Division (CCD)	January 1, 2022
Place		
160	Census Designated Place (CDP)/Zona Urbana and Comunidad	January 1, 2022



The American Community Survey Comparison Profile Suppression



- 2022 ACS 1-year Comparison Profiles not produced for
 - Congressional Districts
 - Public Use Microdata Areas (PUMAs)
 - Urban Areas
- 2022 ACS uses 2020 Census boundaries, not comparable to pre-2022 ACS using 2010 Census boundaries
- Comparison Profiles will resume for these geographic areas with 2023 ACS



The American Community Survey Table-Based Summary File Format



- ACS Summary File includes all estimates and margins of error from the Detailed Tables for all geographies published in the ACS
- It's generally intended for advanced users who work with statistical software
- Prior sequence-based Summary File format is no longer available
- Table-based format is one file for each Detailed Table containing estimates,
 MOEs, for all geographies
- Using the ACS Table-Based Summary File handbook now available



The American Community Survey Population Controls and the ACS



- ACS data are controlled so that the number of housing units and people in certain categories are consistent with the Census Bureau's official estimates from the Population Estimates Program (PEP).
- The population controls for the 2022 ACS 1-year data products will not be fully informed by the 2020 Census.
- The 2022 ACS data products will use the Vintage 2022 "Blended Base" Population Estimates that incorporate the 2020 Census, Vintage 2020 Population Estimates, and the 2020 Demographic Analysis (DA).
 - In the Blended Base at the national level, population totals come from the decennial census, age and sex detail comes from DA, and race and Hispanic origin detail comes from the Vintage 2020 estimates.
- Vintage 2022 "Blended Base" uses group quarters (GQ) total population by facility type information from 2020 Census (previously used Vintage 2020 population estimates)
 - Should yield better population estimates for major GQ types



The American Community Survey New Tables



Table ID	Title
Field of Degree	
B15013	Median Earnings in the Past 12 Months (in 2022 Inflation-Adjusted Dollars) by Sex by Field of Bachelor's Degree for First Major
B15014	Median Earnings in the Past 12 Months (in 2022 Inflation-Adjusted Dollars) by Age by Field of Bachelor's Degree for First Major
Housing Tenure	
B25008A – B25008I	Total Population in Occupied Housing Units by Tenure*
B25008A - B25010I	Average Household Size of Occupied Housing Units by Tenure*
Median Home Value	
B25077A — B25077I	Median Value*
	*Iterated by nine race and Hispanic origin groups, i.e. A=White Alone Householder, etc.



The American Community Survey New Tables



Table ID	Title
Occupancy Status	
B25136	Structure Type by Occupancy Status
B25137	Bedrooms by Occupancy Status
Rent	
B25138	Lower Gross Rent Quartile (Dollars)
B25139	Upper Gross Rent Quartile (Dollars)
Housing Costs	
B25140	Housing Costs as a Percentage of Household Income in the Past 12 Months



The American Community Survey Modified Tables



Table ID	Title
Foreign-Born Population	
B05006	Place of Birth for the Foreign-Born Population in the United States
B05015	Place of Birth by Year of Entry for the Foreign-Born Population
Race	
B02015	Asian Alone by Selected Groups
B02018	Asian Alone or in Any Combination by Selected Groups
C02003	Detailed Race
CP05	Comparative Demographic Estimates
DP05	ACS Demographic and Housing Estimates



The American Community Survey Modified Tables



Table ID	Title
Year Householder Moved In	
B25026	Total Population in Occupied Housing Units by Tenure by Year Householder Moved Into Unit
S2502	Demographic Characteristics for Occupied Housing Units
Housing	
CP04 (Home Value)	Comparative Housing Characteristics



The American Community Survey Comparison Guidance



Do	Do Not
Use ACS for population characteristics (i.e., percents, means, medians, rates)	Use ACS for population totals (instead use decennial census or the Population Estimates Program)
Compare similar period lengths (i.e., 1-year to 1-year and 5-year to 5-year)	Compare estimates from different period lengths (i.e., 1-year to 5-year)
Conduct statistical testing when making comparisons between estimates	Look at estimates alone to decide if they are higher or lower than one another
Compare across geographies and population subgroups using 2022 ACS	Expect ACS estimates to match decennial census counts or estimates from other surveys



The American Community Survey Outline

- Upcoming Releases
- ACS Basics
- Updates for 2022 ACS 1-Year Release
- Resources for Learning More
- Q&A
- Data.census.gov Updates and Accessing Data
- Final Q&A



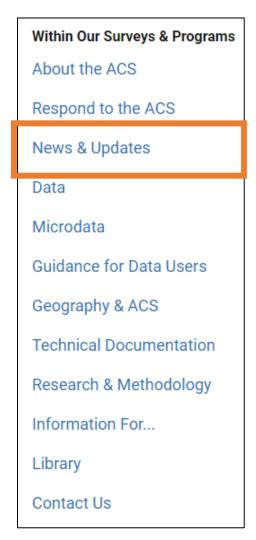
ACS Website

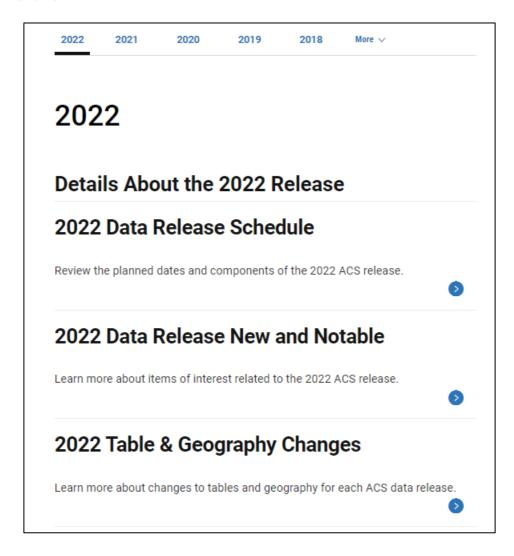


Census Bureau	Partners Researchers Educators Survey Respondents News NAICS Codes Jobs About Us Contact Us Help Topics Data & Maps Surveys & Programs Resource Library Search data, events, resources, and more Q
	// Census.gov / Our Surveys & Programs / American Community Survey (ACS)
Within Our Surveys & Programs	American Community Survey (ACS)
About the ACS	American community survey (Acc)
Respond to the ACS	The American Community Survey (ACS) helps local officials, community leaders,
News & Updates	and businesses understand the changes taking place in their communities. It is the premier source for detailed population and housing information about our
Data	nation.
Microdata	Featured
Guidance for Data Users	reatureu
Geography & ACS	Respond to the ACS
Technical Documentation	Learn the different ways to respond to the American Community Survey online, by phone, by email. Read our FAQs or call us for more help with the survey.



2022 Data Release Information









Technical Documentation

Within Our Surveys & Programs About the ACS Respond to the ACS News & Updates Data Microdata Guidance for Data Users Geography & ACS **Technical Documentation** Research & Methodology Information For... Library Contact Us

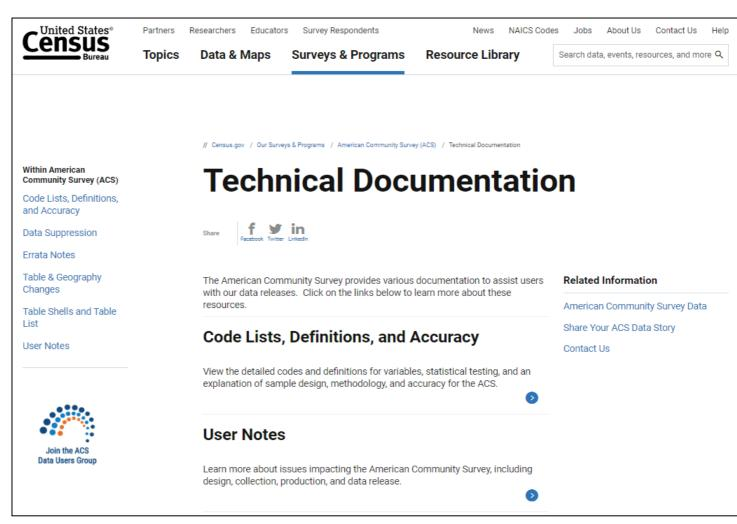






Table Shells and Table List



Code Lists, Definitions, and Accuracy

Data Suppression

Errata Notes

Table & Geography Changes

Table Shells and Table List

User Notes

2022

Table Shells on FTP

Download individual table shells through the file transfer protocol (FTP) site for:

- Detailed Tables
- Subject Tables
- · Supplemental Tables
- Data Profiles
- Comparison Profiles
- 2022 ACS Table Shells

Table Shells for All Detailed Tables

Download table shells for all Detailed Tables in one text file.

2022 ACS Detailed Table Shells
[1.3 MB]

Table List

Download information about ACS tables, including table IDs, titles, universes, as well as 1-year/5-year availability, in one spreadsheet.

X 2022 ACS Table List





The American Community Survey Selected Ways to Access Data





data.census.gov



Application Programming Interface



QuickFacts



My Congressional District



The American Community Survey Outline

- Upcoming Releases
- ACS Basics
- Updates for 2022 ACS 1-Year Release
- Resources for Learning More
- Q&A
- Data.census.gov Updates and Accessing Data
- Final Q&A



The American Community Survey Questions

Please use the "Raise Hand" feature to ask questions

Wait a few seconds before you begin to speak for your mic to be unmuted Questions will be taken by order of when hands were raised

- Recording of today's webinar will be available in Press Kit and posted on Census Academy at: census.gov/data/academy/webinars.html
- Press kit available at: census.gov/newsroom/press-kits/2023/acs-1year-estimates.html

After Questions Stay for a Demo:

Accessing Data in data.census.gov



The American Community Survey Stay Connected















Data Dissemination and Training

✓ Bring our data experts to you.

Request a free data training for your organization.

✓ Receive our <u>Data Gems</u>.

These short "how-to" videos are an easy and quick way to increase your knowledge of Census data. Get them in your inbox!

✓ Get access to our <u>Courses</u>.

You will learn-at-your-own-pace with these video-tutorials designed for different skill levels.

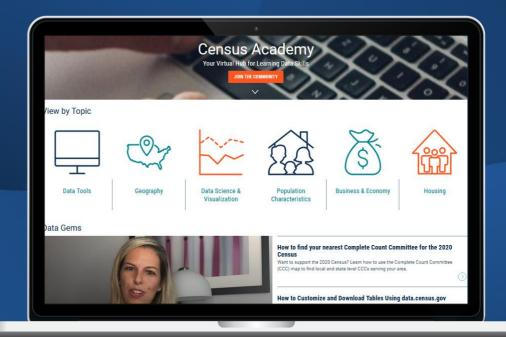
✓ Interact with our instructors via Webinars.

Learn about our data releases and tools while attending these live virtual classes.





Census.gov/Academy



Contact us:

Census.askdata@census.gov 1-844-ASK-DATA

Share your ideas and feedback at census.academy@census.gov

The American Community Survey Embargo



Tuesday, September 12th

2022 ACS 1-year embargo begins at 10:00 am EDT

Embargo Area Press Kit

- Access the embargoed data
- Presentation slides and archived webinar
- News release
- Links to resources on census.gov/acs



The American Community Survey Outline

- Upcoming Releases
- ACS Basics
- Updates for 2022 ACS 1-Year Release
- Resources for Learning More
- Q&A
- Data.census.gov Updates and Accessing Data
- Final Q&A



data.census.gov Updates

- Expanded Filter Panel
- Redesign of Table Header
- Redesign of Variable Selection (Mapping)



data.census.gov Updates

- Expanded Filter Panel
- Redesign of Table Header
- Redesign of Variable Selection (Mapping)

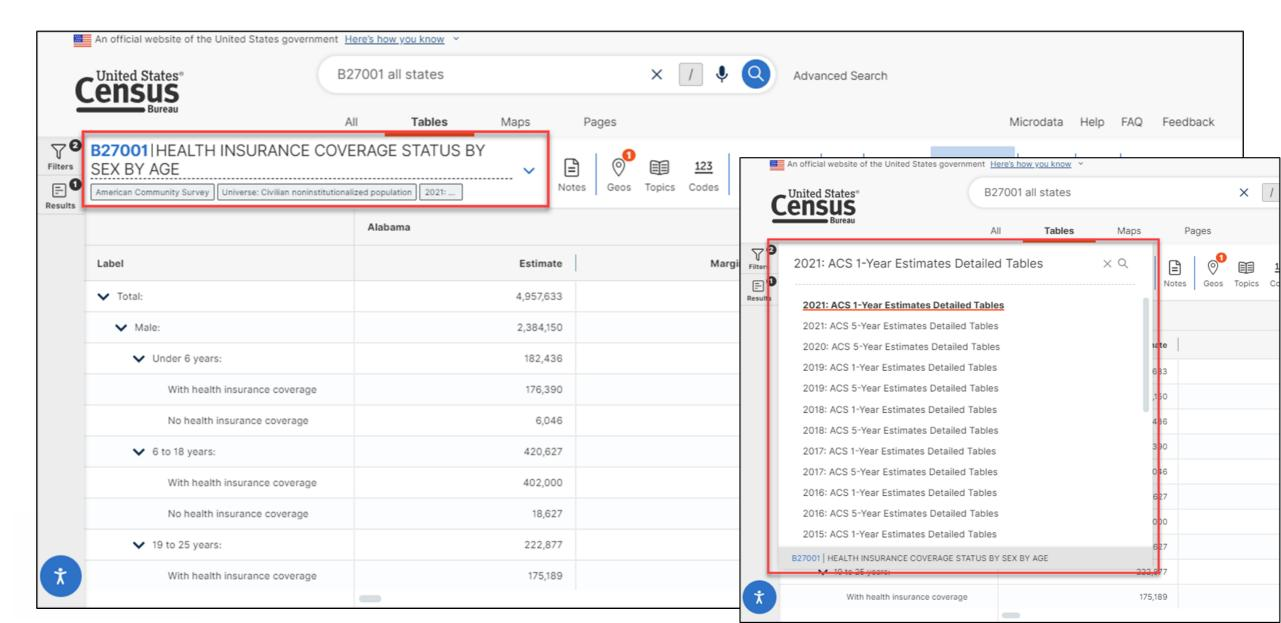


data.census.gov Updates

- Expanded Filter Panel
- Redesign of Table Header
- Redesign of Variable Selection (Mapping)



Redesign of Table Header



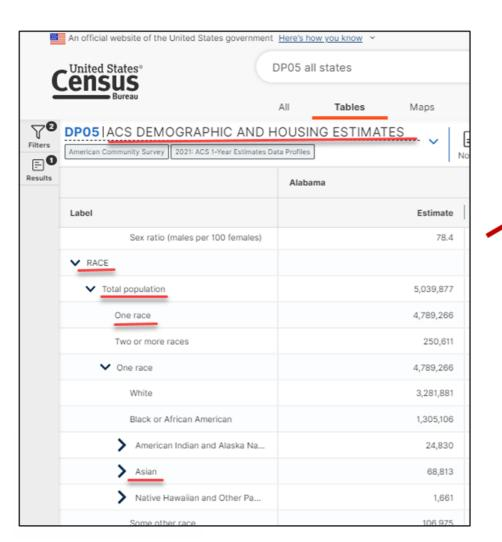
data.census.gov Updates

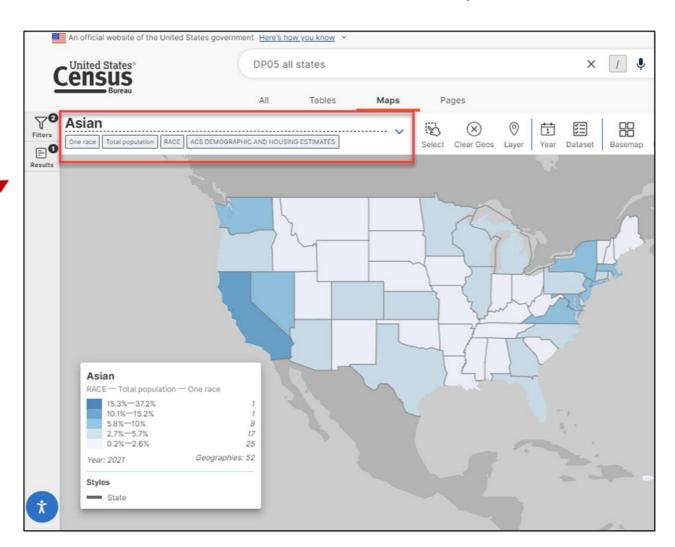
- Expanded Filter Panel
- Redesign of Table Header
- Redesign of Variable Selection (Mapping)



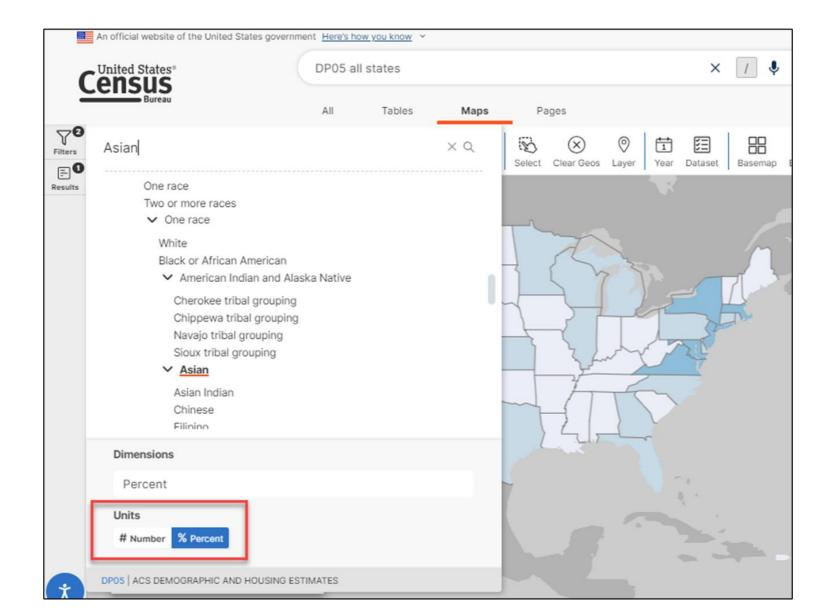
Redesign of Variable Selection (Mapping)

Name of table now appears in the heading, along with labels relevant to the variable shown in the map





Redesign of Variable Selection (Mapping)



Instead of scrolling through a long list, you can quickly switch between Number and Percent estimates



data.census.gov Demo

- 1. Searching by Keyword and Table ID
- Example: "Health Insurance Montgomery County, AL 2021" (Detailed Table)
- Example: "S1903 Cook County, IL 2021" (Subject Table)
- 2. Selecting Multiple Geographies and Table Type
- Example: ACS 1-Year Data Profiles for all states in U.S. in 2021 (Data Profile)
- 3. Selecting A Detailed Population Group
- Example: Marital status of the Vietnamese alone population in U.S. (Selected Population Profile)



data.census.gov Using data.census.gov

- Single Search
- Free form search box
- Advanced Search
- Select search criteria in a step-by-step filtering experience where you select desired checkboxes



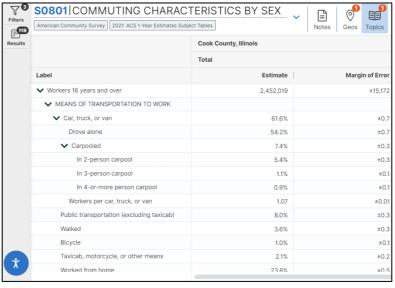
Tips:

- You can find many results with either search option
- The only way to access some of the more complex topics or geographies is by using the Advanced Search.
- If you are not quickly finding the answer to your data question with the single search, give the Advanced Search a try.



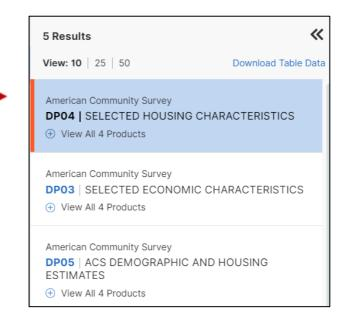
Single Search: Keywords and Codes





DP all states 2021 × / 🎍 🔾

Census
Bureau



- Type keywords or codes to specify your:
- Geography
- Topic(s)
- Year
- Table ID
- Table prefix

Demo

- 1. Searching by Keyword and Table ID
- Example: "Health Insurance Montgomery County, AL 2021" (Detailed Table)
- Example: "S1903 Cook County, IL 2021" (Subject Table)
- 2. Selecting Multiple Geographies and Table Type
- Example: ACS 1-Year Data Profiles for all states in U.S. in 2021 (Data Profile)
- 3. Selecting A Detailed Population Group
- Example: Marital status of the Japanese alone population in U.S. (Selected Population Profile)

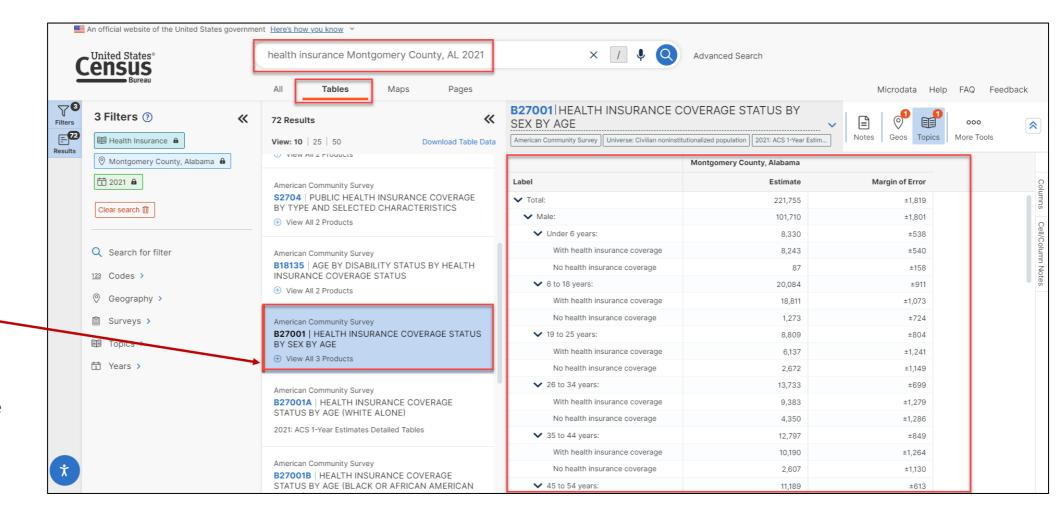


Health Insurance in Montgomery County, AL

- 1. Type keywords (topic, geography, and year): "Health Insurnace Mongomery County, AL 2021" and press enter
- 2. Click Tables
- 3. Scroll and click to view table B27001
- 4. Narrow table results using the filters

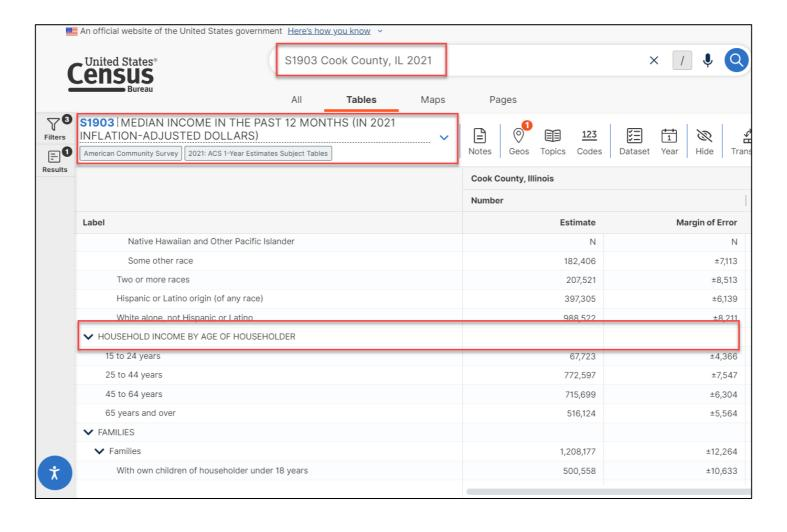
or

Scroll down and click on a new page of results to browse the full set of 72 tables





data.census.gov Subject Table S1903 in Cook County, IL



- 1. Type
 keywords and
 codes (table ID,
 geography, and
 year): "S1903
 Cook County, IL
 2021" and
 press enter
- 2. View Result

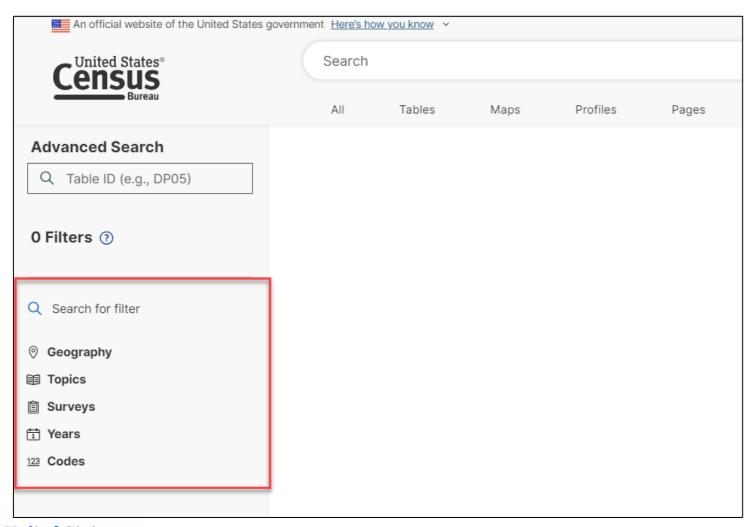


Demo

- 1. Searching by Keyword and Table ID
- Example: "Health Insurance Montgomery County, AL 2021" (Detailed Table)
- Example: "S1903 Cook County, IL 2021" (Subject Table)
- 2. Selecting Multiple Geographies and Table Type
- Example: ACS 1-Year Data Profiles for all states in U.S. in 2021 (Data Profile)
- 3. Selecting A Detailed Population Group
- Example: Marital status of the Vietnamese alone population in U.S. (Selected Population Profile)



Advanced Search: More Complex Searches



Use Advanced Search to specify:

- Geographies with:
 - Complex names (ex: tracts)
 - Collections (ex: all places in RI)
 - Components (ex: urban/rural)
- Multiple Topics
- Survey/Program/Table Type
- Population Groups
 - Race, Tribal, Hispanic Origin, Ancestry, and Foreign Born groups



Selecting Year, ACS 1-Year Estimates, and Product Type

- 1. Click Survey
- 2. Select **Product Type**

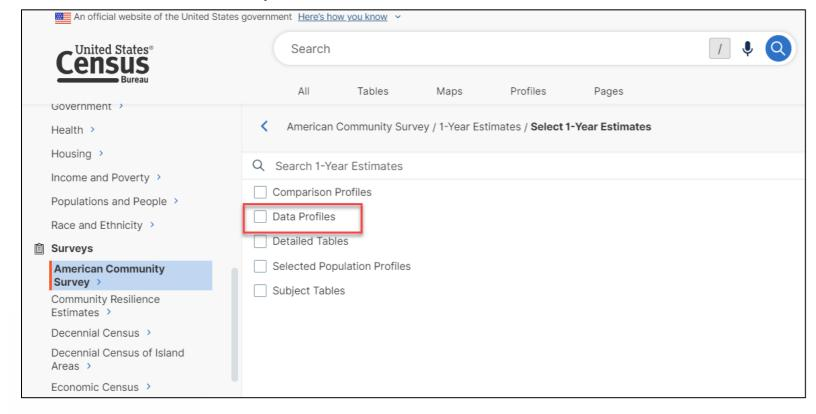
(example: American

Community Survey →

1-Year Estimates →

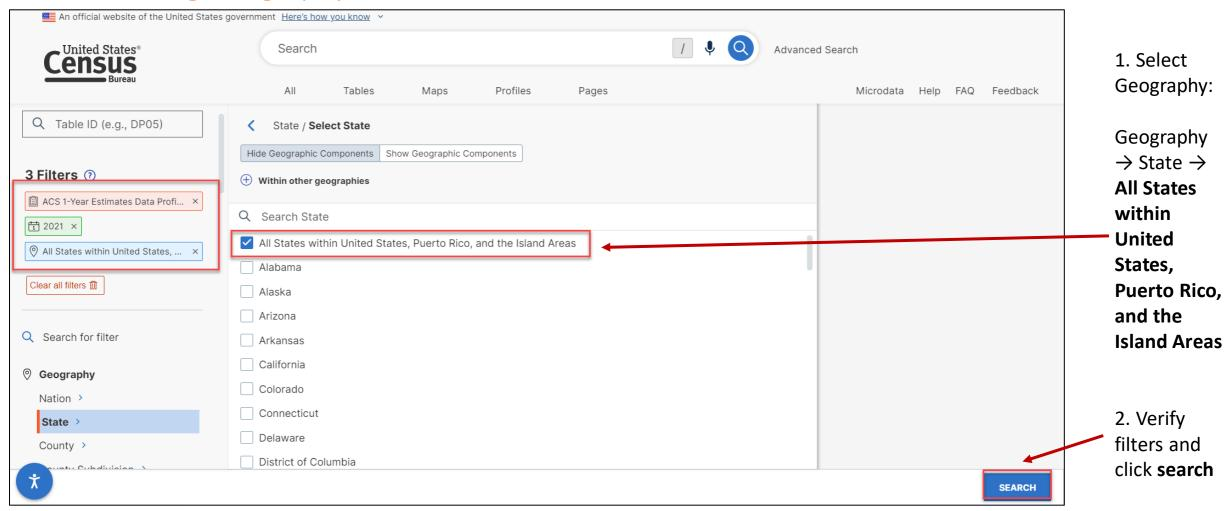
Data Profiles)

- 3. Click Years
- 4. Select **2021**



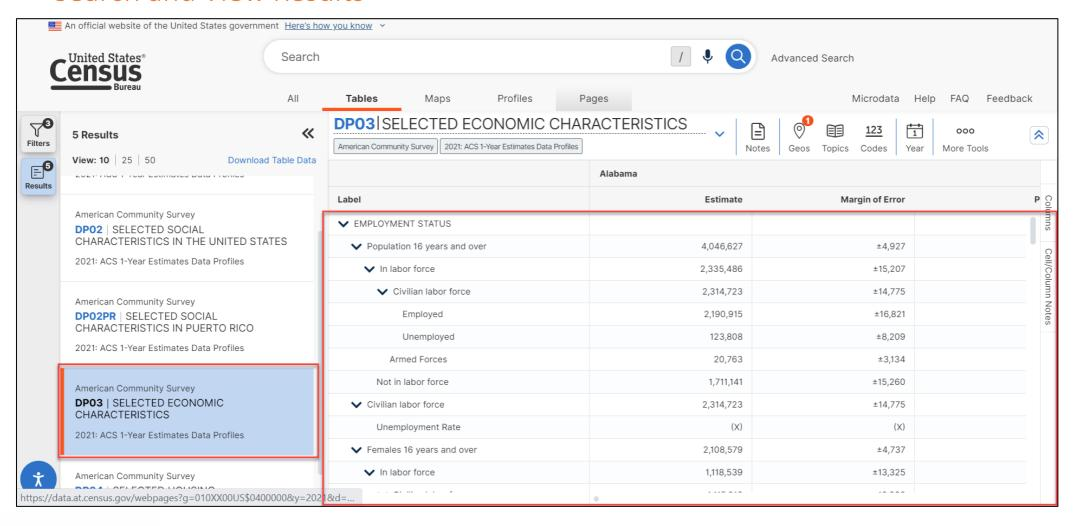
Housing >
Income and Poverty >
Populations and People >
Race and Ethnicity >
Surveys ■ Surveys
American Community Survey
T Years
2021
2019
2018
2017
2016
2015
2014
2013
2012
2011
2010

data.census.gov Selecting Geography





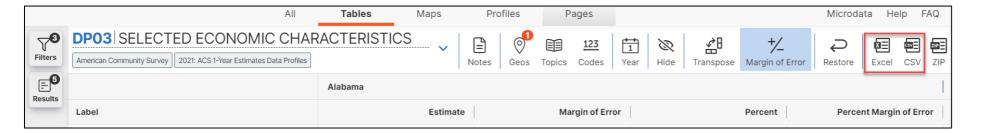
Search and View Results

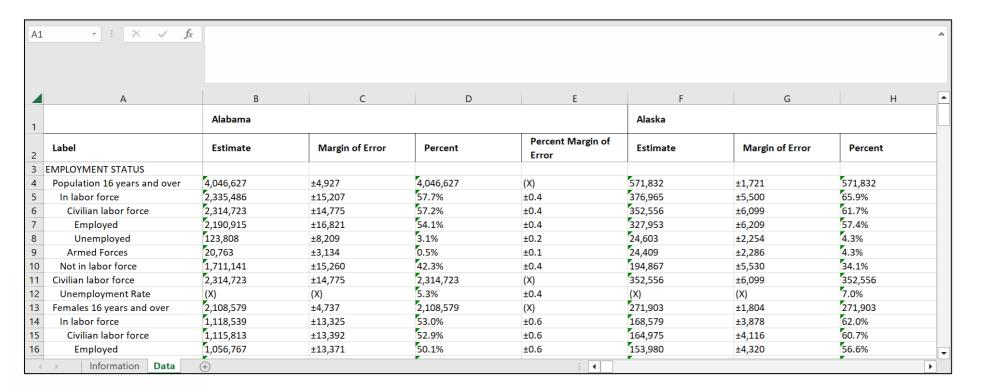


- 1. Click through table titles to explore the data
- 2. View your results



data.census.gov Export Data in a Presentation Friendly Format

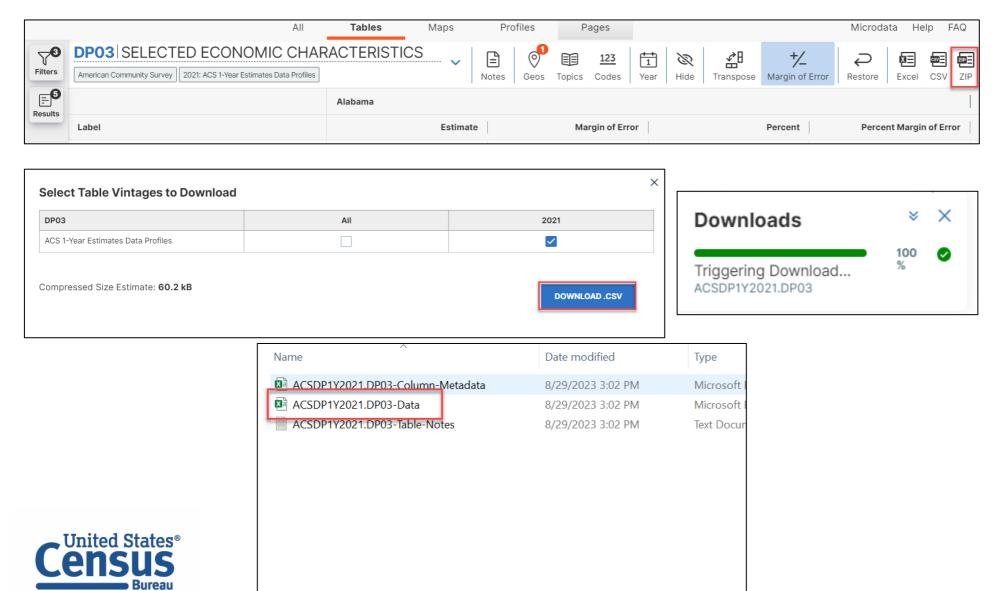




Use Excel or CSV buttons to export the table

- 1. Excel button will export the table as an Excel workbook
 - First worksheet, labeled 'Information,' provides information about the table
 - 2. Second worksheet, labeled 'Data,' provides the actual table of data
- 2. CSV button will export the table in a .csv format

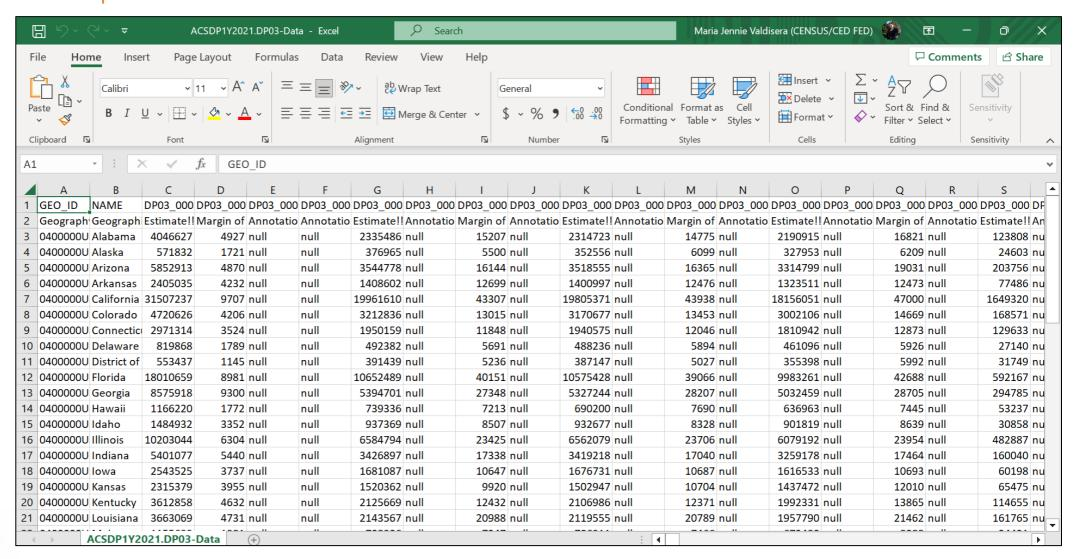
Download Data in a Machine-Readable Format



- 1. Click the ZIP button at the top of the table
- 2. Verify the product and year
- 3. Click Download .CSV
- 4. Once the status reaches 100%, you should receive the prompt to open the .zip file
- 5. Open the .zip file and double click the file that has "data" in the naming convention

data.census.gov Download Output

Output is a flat .csv file, where each geography has its own row





Demo

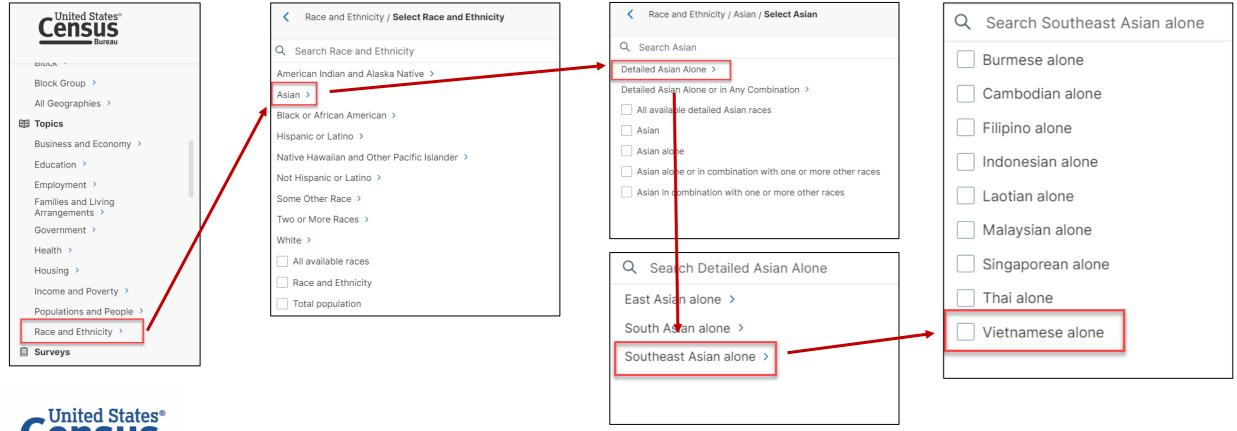
- 1. Searching by Keyword and Table ID
- Example: "Health Insurance Montgomery County, AL 2021" (Detailed Table)
- Example: "S1903 Cook County, IL 2021" (Subject Table)
- 2. Selecting Multiple Geographies and Table Type
- Example: ACS 1-Year Data Profiles for all states in U.S. in 2021 (Data Profile)
- 3. Selecting A Detailed Population Group
- Example: Marital status of the Vietnamese alone population in U.S. (Selected Population Profile)



Selecting Detailed Population Group

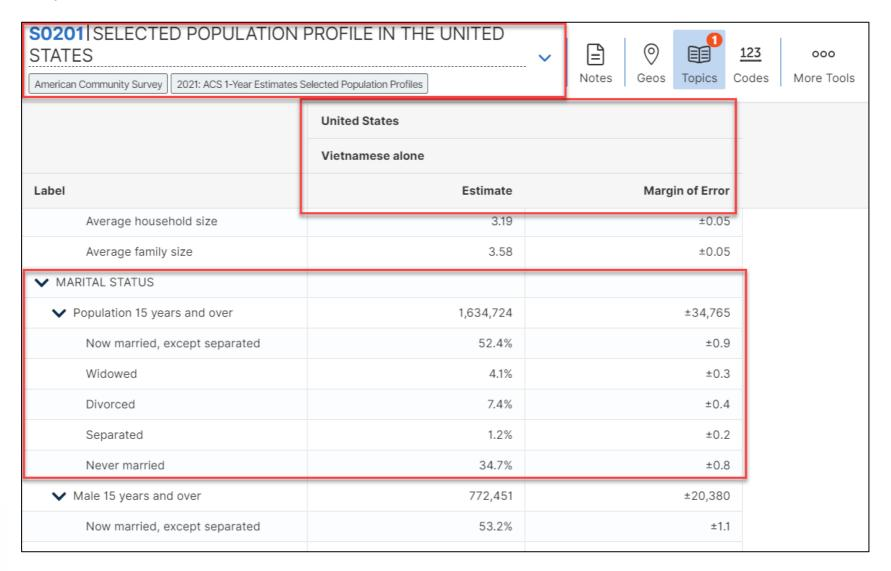
Select Detailed Population Group(s) using Advanced Search **Topics**:

- Populations and People: Use to select ancestry & country of birth groups
- Race and Ethnicity: Use to select race, tribal, and Hispanic Origin groups



Example: Topics \rightarrow Race and Ethnicity \rightarrow Asian \rightarrow Detailed Asian alone \rightarrow Southeast Asian Alone \rightarrow Vietnamese alone

Selected Population Profile





data.census.gov Stay Connected

data.census.gov Resources page:

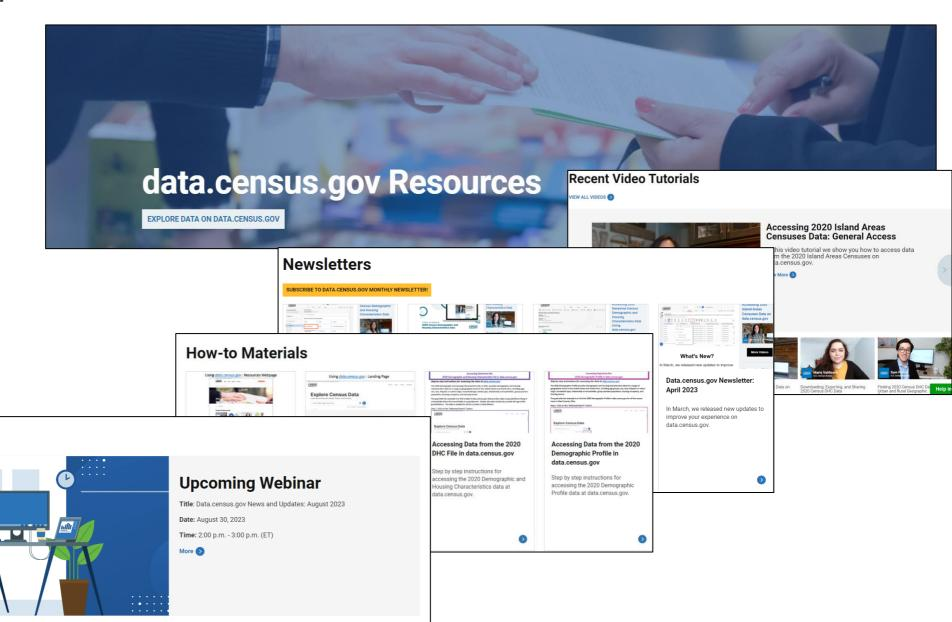
census.gov/data/what-is-data-census-gov.html

Feedback: Email comments

Webinars

and questions to

census.data@census.gov



VIEW ALL RECORDED WEBINAR



The American Community Survey Outline

- Upcoming Releases
- ACS Basics
- Updates for 2022 ACS 1-Year Release
- Resources for Learning More
- Q&A
- Data.census.gov Updates and Accessing Data
- Final Q&A



The American Community Survey Questions



Please use the "Raise Hand" feature to ask questions

Wait a few seconds before you begin to speak for your mic to be unmuted Questions will be taken by order of when hands were raised

- Recording of today's webinar will be available in Press Kit and posted on Census Academy at: census.gov/data/academy/webinars.html
- Press kit available at: census.gov/newsroom/press-kits/2023/acs-1year-estimates.html



The American Community Survey Embargo



Tuesday, September 12th

• 2022 ACS 1-year embargo begins at 10:00 am EDT

Embargo Area Press Kit

- Access the embargoed data
- Presentation slides and archived webinar
- News release
- Links to resources on census.gov/acs



The American Community Survey For Further Information

Scan to Sign up for Email Alerts ->



Media

Public Information Office pio@census.gov 301-763-3030

Non-Media

Customer Service Center 1-800-923-8282 or 301-763-INFO (4636)

Press Kit

census.gov/newsroom/press-kits/2023/acs-1year-estimates.html

Website

census.gov/acs

Source Us

U.S. Census Bureau, 2022 American Community Survey, 1-year estimates



Please complete our brief evaluation – Tell us what we did well and what we can improve!

Link to evaluation will appear after you exit the webinar



American Community Survey 2022 ACS 1-Year Estimates

Pre-Release Webinar September 7, 2023

